ORIGINAL RESEARCH PAPER

Integrating Plan for Backwaters Transportation with Tourism Development: A Case Study of Kochi City Region

Bigith. V.B. *1, H.S. Kumara2

¹Doctoral Student and Planner Associate, Town and Country Planning Department, Government of Kerala, Kerala.

²Assistant Professor, Urban and Regional Planning, School of Planning and Architecture, University of Mysore, Mysuru-570006. Karnataka.

Received 12 Apr 2020

revised 20 Sep 2020

accepted 25 Oct 2020

available online 10 Nov 2020

ABSTRACT: Kerala is one of the fastest growing urbanising states in India and half of the population residing in urban areas. The Kochi city region is having a population of 2.119 million (Census, 2011) and it is situated on the western coast of India in Ernakulam district of Kerala. Kochi is abundantly blessed with waterways with over 1,100 kms. However, only forty kilometers out of these are considered navigable for motor boats (IWAI). The aim of study is to evaluate whether and how Inland Water Transport can provide a valuable input to reimagining Kochi City Region through tourism development. The objective of the study is to assess existing Inland water transportation with tourism development and integrating plan for Backwaters Transportation with Tourism Development. This paper identifies a conceptual framework within which the effect of Backwater transportation with tourism development. The study is mainly based on secondary sources of data including availability of infrastructure facilities at ferry station and tourist spots etc. Visual survey was conducted in ferry stations, tourist spots and tourist circuits and about 70 structured interview questionnaires were used to elicit the information from tourist, private boat operators and stakeholders in Kochi City Region through Opinion Survey. This paper attempts to analyze the efficiency of Backwaters transport with tourism development and explore sustainable development of tourism through integrating inland water transport for reimagining the Kochi City Region.

Keywords: Backwaters, Transportation, Inland Water Transport, Sustainable Tourism Development, Kochi City region.

INTRODUCTION

Inland waterways make a valuable contribution to people's quality of life in Kerala and it provides a diverse benefits including transport, recreational opportunities, drainage services, regeneration benefits and non-use values. The Inland Water Transport (IWT) System is a form of transportation caters to the movement of passengers and freight traffic, even though it's slow in turn-around. The Canals and Waterways is an integral part of metropolitan areas, the development plan must be focussed on restored and rejuvenated (Sobhanlal Bonnerjee,

*Corresponding Author Email: bigithboss008@gmail.com

2013). A waterway provides to development of economic and recreational activities, tourism industry, enhance the socio-economic life of local community and provide sustainable mobility (Sulaiman M. et al., 2010). Besides this, the IWT system is widely regarded as economic, environment friendly and energy efficient mode of transportation. Subsequently it is necessary to revitalize this system, not only, for inland Navigation, but also to harness the enormous potentials in other sectors of our economy. Various attempts has been made to understand the various issues involved in the government playing a more proactive role in the promotion of IWT mode with

a view of providing long term guidelines to policy making and implementation(Sriraman S.,2010).

The Backwaters in Kerala consists of Allapuzha, Kottayam, Trivandrum, Kollam, Kuttanad, Kozhikode, Kazaragod, Cochin and Kumarakum backwaters. A network of lakes, rivers and canals fringe the coast of Kerala. Of the 29 major lakes on the backwaters, seven drains into the sea. Stretched over a total expanse of 1500 kms, the backwaters have a network of 44 rivers, lagoons and lakes from north to south. The various studies have made attempt to find out the effect of backwater tourism on the environment and the use of Kettuvallom by tourists arriving at backwaters of Kerala were made there was ample evidence to conclude that there is an adverse effect of backwater tourism on environment, and house boats (Kettuvallom) are the integral part of backwater tourism (Siby Zacharias et al. 2008).

Kerala is one of the fastest urbanising states in India and half of the population residing in urban areas. The Kochi city region is having a population of 1.22 million (Census, 2011) and it is situated on the west-

ern coast of India in Ernakulam district of Kerala. It is bound by Thrissur on the north, Idukki on the east and Kottayam and Alappuzha to the south. It has historically been the ancient trade gateway to the hills of Kerala which were revered by the traders for the spices it produced. It is, by all accounts, the commercial and industrial capital of Kerala. Blessed with natural beauty and good climate, the city is well connected other Indian metropolises such as Mumbai, Chennai and Bengaluru by road, rail and airways (Centre for Public Policy Research, 2012).

Demography and Land use of Kochi City Region

TKochi City Region consists of Corporation of Kochi, Five Municipality and Eleven Panchayaths. Total area constituted is about 369.72 Sq.Km and total Population of the region is 1.22 million (as per census 2011) details are shown in the table 1.

Sl. No.	Name of Local body	Area(Sq.Km)	Population(2011)
1	Corporation of Kochi	94.88	610398
2	Thripunithura(M)	18.69	69390
3	Kalamassery(M)	27.00	71038
4	Maradu(M)	12.35	44704
5	Thiruvankulam	10.49	23160
6	Thrikkakkara(M)	27.46	77319
7	Cheraneloor	10.59	30594
8	Eloor(M)	14.21	36722
9	Varapuzha	7.74	26750
10	Kadamakkudy	12.92	16295
11	Mulavukadu	19.27	21833
12	Elamkunnapuzha	14.47	50714
13	Njarackal	8.60	23760
14	Kumbalam	20.79	29193
15	Kumbalanghi	15.77	28248
16	Chellanam	17.60	37399
17	Vadavukade-Puthenkurisu	36.89	24911
	Total	369.72	12,22, 428

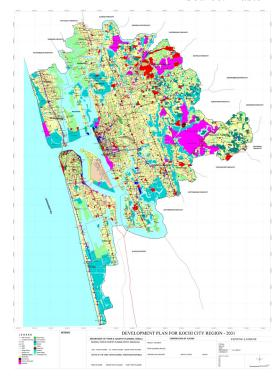
Table 1: Population and area of Local bodies in Kochi city region Source: Master plan of Kochi City Region and Census of India, 2011

CSpatial Growth and land use of Kochi City Region shows that, about 43.43% predominately in residential use and followed by 18.96% is water bodies, which makes more potential for development of backwaters Inland Water Transport by integrating

tourism places in Kochi City Region as per the Development plan for Kochi City Region, 2031 shown in the Table 2 and land use map in Figure 1.

Sl. No.	Land Use-2009	Area (Ha)	Percentage to gross area
1.	Residential	16057.9	43.43
2.	Commercial	367.1	0.99
3.	Public and Semipublic	1538.37	4.16
4.	Industrial	2123.18	5.74
5.	Transportation	1486.35	4.02
6.	Park and Open spaces	113.79	0.31
7.	Hazardous	23.66	0.06
8.	Other (SEZ and Unclassified area)	397.3	1.07
9.	Paddy land	6817.55	18.44
10.	Dry Agriculture	754.06	2.04
11.	Water bodies	7011.43	18.96
12.	Port land(Puthuvype)	281.12	0.76
	Total	36971.81	100.00

Table 2: Land use classification for Kochi city region-2009 Source: Master Plan of Kochi city region



2.1. Kochi City region growth rate, density

Urbanisation trend in Kerala is at an alarming rate. Kerala is one of the fastest growing urbanising states in India and half of the population residing in urban areas. It is noticed that urban population in Kerala was 25.97% in 2001 census has increased to 47.72% as per 2011 census. Similarly in Ernakulam district the urban population was 47.56% has increased to 68.10% in 2011 and districts stands the highest rate of urbanisation in the State, the details is shown in the table 3.

The overall density of Kochi City Region is 33.06 persons per hectare. It is noticed that Kochi corporation limit is having maximum population density of 64.33 persons per hectare.

Figure 1: Existing land use of Kochi City Region-2009

Year	Population(in lakhs)								
	India			Kerala			Ernakulam		
	Total	Urban	% Urban	Total	Urban	% Urban	Total	Urban	% Urban
1971	5481.60	1091.14	19.91	213.47	34.66	16.24	23.83	6.36	26.69
1981	6833.30	1594.63	23.34	254.54	47.71	18.74	25.35	10.03	39.56
1991	8463.03	2176.11	25.71	290.99	76.80	26.39	28.17	13.73	48.74
2001	10270.20	2853.55	27.78	318.39	82.67	25.97	31.06	14.77	47.56
2011	12101.90	3770.96	31.16	333.87	159.32	47.72	32.82	22.35	68.10

Table 3: Urbanization trends in India, Kerala and Ernakulam

Source: Census of India 1971-2011

2.2. Tourism Significance

Being the commercial and industrial capital of southernmost state of India, Kochi is home for a variety of modern and traditional activities. Kochi is popularly known as 'Queen of the Arabian Sea' by virtue of its location and the existence of a major harbour. The tourist's arrivals statistics in Ernakulam district and Kerala shown in table 4.

Year	Kerala	Ernakulam	Percentage of tourist reaching Ernakulum	
	Foreign Domestic	Foreign Domestic	;	
2017	1091870 14673520	453973 3285088	23.72	
2015	977479 12465571	383643 2897819	24.41	
2014	923366 11695411	372997 2724718	24.55	
2013	858143 10857881	352314 2545573	24.73	

Table 4: Tourist arrivals statistics of Kerala and Ernakulam district Source: Kerala Tourism Statistics, 2013-2017

It is noticed that on an average about 25% of the tourist arriving in Kerala is visiting to the Ernakulum district; there is a potential for development of backwater inland water transport by integrating tourism places in Kochi City Region.

Existing Inland Water Transportation System in Kochi city region

There are about 1,100km of waterways in Kochi city region alone. Out of this about 40 km of rivers and canals are navigable by motorized crafts. National water ways No- 3 connecting Kollam and Kottappuram passes through the region, the navigable routes in Kochi city region is shown in Table 5.

SI.No.	Name of Water body	Length(Km)
1	Edapally Canal	10.00
2	ThevaraPerandoorThodu	7.50
3	Chilavannur Canal	4.40
4	Thevara Canal	1.50
5	Market Canal	1.00
6	Mullassery Canal	1.50
7	Manthara Canal	3.50
8	Rameswaram Canal	2.00
9	Pandarachira Canal	3.50
10	PashniThodu	1.50
11	PallichalThodu	4.00
	Total	40.40

Table 5: Inland water ways canals navigable in Kochi city region

Source: Traffic and Transportation System for Cochin. City, NATPAC 2008

Existing Inland Water Transportation Routes in Kochi

The entire development in the low lying coastal areas has been dependent on canal systems integrated by backwaters, lagoons and estuary and was instrumental for trade and commercial activities (Kochi Development Plan for 2031). The canal network in Kochi is very much intervened with rivers and backwaters. Most of the traditional areas and heritage zones are connected by such canal system. Water transport in Kochi city region is on the decline due to the construction of bridges connecting islands on the western part of the city (Prageeja K.,2011). There are very limited passenger boat services operating from Ernakulam jetty. The main routes served by the water transport are shown in the table 6.

Sl.No	Route	No.of Ferry
1	Vytalla-Kakkanad	1
2	Ernakulam-Varapuzha	2
3	Ernakulam-Vypin	2
_4	Ernakulam-Mattancheri	4
	Total Schedule Service	9

Table 6: Existing ferry services to various routes Source: Kerala State Water Transportation Department (KSWTD), 2015

As of 2015, 125 services are operated by the Kerala State Water Transport Department (KSWTD) from Ernakulam to Fort Kochi, Vypeen, Mattancherry and Varapuzha shown in table 7.

SI.No Route Number of Trips						
		2015	2010	2005		
1	Vytalla-Kakkanad	8	NA	NA		
2	Ernakulam-Varapuzha	26	15	NA		
3	Ernakulam-Vypeen	26	17	25		
4	Ernakulam-Mattancheri	24	25	49		
5	Ernakulam-Fort Kochi	41	48	21_		
	Total	125	105	95		

Table 7: Number of trips to various routes from 2005 to 2015

Source: Kerala State Water Transportation Department (KSWTD), 2015

Inland Water Transport Routes connected with Tourist Spots

Kochi city region has most important tourist spots connected to Inland Water Transport. The major tourist destinations in the Kochi city regions are Fort Kochi beach, Chinese fish net, Mattanchery Palace, Jewishish Synagogue and Wellington Island etc. as shown in the Figure 1. Fort Cochin is counted among the major tourist attractions of present day Kochi in Kerala, but it was earlier a fishing village of no significance during the pre-colonial Kerala. It was christened as Fort Kochi after this territory was given to the Portuguese in the year 1503 by the Raja of Kochi. The Willigndon Island is an artificial manmade island created from the sand dug out while deepening Kochi port. It has been named after Lord Willingdon, the former Madras governor, who was instrumental in implementing this island project. It was the Portuguese who, after grabbing Cochin from the Dutch, had initially built the Mattanchery Palace in 1557. They, then, gifted it to the Raja Veera Kerala Varma of Cochin, as compensation for a temple they had destroyed, and also as a bribe to gain favors from the ruling dynasty. The Jewish Synagogue is the oldest synagogue in all the Commonwealth of Nations. The synagogue was built on a land gifted to the Malabari Yehuden community by Raja Varma, the then, Raja of Kochi and shares a common wall with the famous Mattancherry Palace temple. Figure 2 Shows the water transportation routes that can be linked with tourist spots in Kochi City region.



Figure 2: Inland Water Transport Connecting to Tourist spots in Kochi City region

A comparative analysis have been made to water ways and road ways with respect to distance, travel time and fares for selected tourist locations in Kochi City Region. It is observed that, water ways is cheaper and faster as compared with the road ways. The details are shown in table 8.

Route	Water ways			Road ways		
	Distace(Km)	Travel time	Fare(Rs)	Distace(Km)	Travel time	Bus Fare(Rs)
EKM-W.ISLAND	2.8	10 MIN	3	10.4	27 MIN	10
EKM-FORT KOCHI	3.2	20 MIN	4	13.6	32 MIN	14
EKM -MATTANCHERI	4.4	35MIN	7	11	28 MIN	10
EKM-VYPIN	3.3	20MIN	5	7	15 MIN	8

Table 8: Comparative analysis of waterways and road ways in selected tourist spots Source:Primary survey, 2015

Opinion Survey Findings

Methodology and Sample size of opinion survey

The structured questionnaires were used to elicit the information and sample size was selected based on the random sampling method. About 30 stakeholders, 65 tourist in selected tourist places and 40 passengers in the ferry was surveyed. The data is analysed by using SPSS windows 16.0.

Survey Findings

It is oticed that nearly 20-25% of the travellers in ferry passengers are tourist and remaining were localities travelling for their daily needs. An overwhelming 80% of the stake holders had an opined that majority of the travel problems among the tourist can be solved by developing a well-connected network of water transportation system. About 50% of the respondents had the opined that water transportation can be developed as alternate means to reduce pressure on road and rest 50% opined that developing metrorail, monorail and Bus Rapid Transit System (BRTS) can address this issue. As shown in chart 1 majority of respondent had an opinion that the staff strength is inadequate in water transportation department and more fund is needed to be invested in this sector for development.

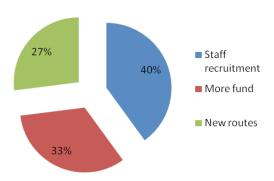


Chart 1: Stakeholders perception about water transportation

About 60% of the respondents had the opinion that it is necessary to strengthen the existing water transportation system in the Kochi city region. Out of which 40 % had the opinion that there is necessity of further staff and ferries, 33% had the opinion that more funds should be allotted for developing the water transportation system and remaining had the opinion that ferry services should be started to new routes in Kochi city region.

About 27% of the ferry passengers had the opinion that there is no proper connectivity from the ferry station to their respective destination (shown in chart 2). Other 27% of ferry passengers had the complaint that the roads to ferry station were very narrow and also proper direction boards were not there to ferry stations. 16% of the respondents were not satisfied with the toilet facilities.14% were having complaint about parking facilities.6% were

complaining about the waiting lobby and remaining 10% about ferry speed and number of services.

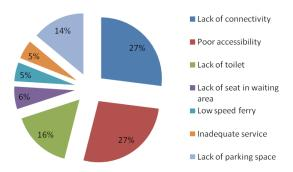


Chart 2: Ferry passengers perception about water transportation

Overwhelmingly 46% of the respondents among tourist were having suggestion that government should also enter in to houseboat services and also other tour packages in Backwaters of Kochi in order to avoid the over exploitation of private houseboats in kochi. About 23% suggested about integrating water transportation to road ways and upcoming metro rail project in Kochi, 15% had the opined about improving the toilet and waiting lobby and providing locker facilities in ferry station.11% had opinion of starting speed boats and 5% had the opinion of knowing the ferry service details online on website.

Issues and options for integrating tourism and inland water transport for reimagining of the Kochi City region

•At Ernakulam ferry station it is noticed that the access road to the ferry station is in dilapidated situation and needed to be repaired .As far as the facilities provided to the general public needed to be improved as there is no locker facility for keeping luggages, inadequate number of chairs in waiting lobby also during peak hours

since long queues are seen in front of ticket counters automatic ticket counters also needed to be installed. A subway is also needed from proposed metro station at Maharajas college to ferry station to avoid difficulty in crossing the road .For attracting more tourist to the ferry station the building needed to be reconstructed with multi shopping complex, cinema theatre etc. Also necessary improvement is also needed as far as ferry service is also considered inclusion for separate services for tourist and fast boat and other recreational activities also needed to be started.

- WellingtonIsland,Fortkochi,Mattanchery and Vypin ferry station is considered to be secondary stations and the development at this station needed to be supportive to Ernakulum ferry station. Common improvement required is in providing the water, toilet and restaurant facility, providing parking facility near station. At Wellington Island and fort Kochi feeder bus service from tourist location to ferry station is also suggested.
- Other issues identified are regarding the safety provided to tourist at destination. It is noticed that some of these location is antisocial activities were happening to avoid this police force needed to be at this location in addition to this exploitation of retail and footpath sellers also needed to be avoided. The street vendors at this locations needed to be shifted to dedicated spaces nearby tourist spots.

Conclusions and Suggestions

It is noticed that backwaters of Kochi city region is having enormous potential for boosting the development of region. The development potential of backwater water transport is properly captured and

utilised the growth of tourism sector in Kochi. The visual survey and opinion survey outcomes conclude that there is a magnificent opportunity for reimagining Koch City region by integrating backwater transport by exploring sustainable tourism development.

Kochi city region is well connected neighbouring through districts backwaters. Hence, the water metro can be an option connecting the backwaters of Kochi to neighbouring station. The speed boat services can be started from Ernakulum to Cochin International Airport will attract more foreign tourist and a separate tour packages need to be started connecting all backwater tourist spots in Kochi city region. In addition to this, tax holidays can be given by for promoting Movies in backwaters and integrating local customs and traditions of Kerala such as watching toddy tapping, snake-boat race, Kathakaliand Mohiniattam Performance, duck farming, coir making etc. It is an additional opportunity to boosting Kochi city region economy to attracting the domestic as well as non-domestic tourists by integrating backwater inland water transport with exploring sustainable tourism development.

References

Draft Transport Policy, 2011 Government of Kerala: Retrieved from https://kerala.gov.in

Dr.S.Sriraman .(2010). Long term perspective on Inland water transportation in India: Rites journel publication.

Govt of Kerala.(2013).Economic Review about Inland Water Transport.

Kerala tourism development corporation; Tourist statistics-2013-

- 17:Retrieved from www.keralatourism. org
- National Transportation planning and Research centre (2008). Traffic and Transportation System for Cochin.
- Master plan of kochi city region 2031
- Prageeja K (2011). Alternative strategies for mass transportation an Indigenous way: Retrieved from http://library.cept.ac.in
- Prefeasibility study of urban transport in kochi(2010). City development initiative for Asia: Retrieved from https://cdia.asia
- Siby Zacharias, James Manalel, M.C. Jose and Afsal Salam (2008).Backwater Tourism in Kerala: Challenges and Opportunities: Retrieved from dspace. iimk.ac.in
- Sobhanlal bonnerjee(2013).Inland waterways for low- cost eco friendly urban development the case of Kolkata,France:Retrieved From 26th World canal conference Toulouse France
- Sriraman S (1998). Inland Water Transport in India: Issues and Prospects, New Delhi: Asian Transport Journal.
- Sulaiman M. Yassinand Hayrol Azril Mohamed Shaffril,(2010). Prospects of Waterway Development as a Catalyst to Improve Regional and Community Socio-Economy Level: Retrieved from thescipub.com.
- Yogi Joseph (2012). A study on Inland water Transportation in Kochi City Region: Retrieved from www.cppr.in/